Stipa ucrainica (Poaceae): a recently recognized native species of the Bulgarian flora

Iva Apostolova¹, Antoaneta S. Petrova², Tenyo Meshinev¹ & Jiří Danihelka^{3, 4}

- ¹ Institute of Botany, Bulgarian Academy of Sciences, Acad. Georgi Bonchev St., bl. 23, 1113 Sofia, Bulgaria, e-mail: iva@bio.bas.bg
- ² Botanical Garden, Bulgarian Academy of Sciences, P.O.Box 664, 1000 Sofia, Bulgaria, e-mail: petrovabotgar1@abv.bg
- ³ Department of Botany and Zoology, Masaryk University, 2 Kotlářská St., CZ-611 37 Brno, Czech Republic, e-mail: danihel@sci.muni.cz
- ⁴ Institute of Botany, Department of Ecology Brno, Academy of Sciences of the Czech Republic, 3b Poříčí St., CZ-603 00 Brno, Czech Republic

Received: December 05, 2007 ▷ Accepted: March 02, 2008

Abstract. *Stipa ucrainica* of the *S. dasyphylla* group is reported here as a recently recognized species of the Bulgarian flora, found in three sites in Northeast Bulgaria and in the Black Sea Coast floristic regions. Its occurrence in a fragment of a lowland steppe community confirms that West Pontic grass steppes represent the natural vegetation of some parts of Northeast Bulgaria.

Key words: Bulgaria, feather grass, steppes, Stipa dasyphylla group, Stipo ucrainicae-Festucetum valesiacae

Introduction

Northeast Bulgaria is strongly influenced by agricultural practices, with the remaining natural and seminatural habitats confined to small patches of landscape, usually with shallow soils. Nevertheless, that part of the country still harbours valuable fragments of steppe vegetation (Jordanoff 1936; Tzonev & al. 2005; Apostolova & Meshinev 2006). In the process of identification of Important Plant Areas in Bulgaria, a fragment of a steppe community with feather-grasses (Stipa spp.) near the village of Tyulenovo (Dobrich district) was visited and studied by I. Apostolova, A. Petrova and T. Meshinev in May 2007. The unknown dominant Stipa species with hairy leaves, rather large lemma with seven lines of hairs, an awn divided into a bigeniculate, glabrous columna and a hairy seta, was clearly referable to Stipa L. sect. Stipa, as circumscribed by Cvelev (1976: 586-592) and Martinovský (1977: 100–109). Following Morariu (1972) and Martinovský (1980), it was finally identified as *S. ucrainica* P.A. Smirn. (Smirnow 1926), a member of the *S. dasyphylla* group (Martinovský 1980).

Without knowing this, J. Danihelka, identifying *Stipa* specimens collected during the 9th OPTIMA expedition to Bulgaria in 1999 (acquired in exchange with W), arrived to the same conclusion. Later on, another specimen of *S. ucrainica* from Bulgaria was found at BRNU. A search in the relevant literature has shown that these are the first records of *S. ucrainica* from Bulgaria.

The purpose of this paper is (1) to provide a description of this species, together with some taxonomical information, and (2) to consider the phytosociological and phytogeographical aspects of this find. The site was first visited in late August 2005, when the vegetation had absolutely withered, so determination of the dominant Stipa species has failed. The field work for this paper was done in May 2007. Vegetation sampling followed the Braun-Blanquet approach (Westhoff & van der Maarel 1980). The vegetation was recorded from two relevés, each on a sampling plot of 16 m². The geographical coordinates were measured by a Garmin-Etrex GPS (WGS84 system).

The taxonomy and nomenclature of the species follow Kozhuharov (1992), the classification of floristic elements follows Assyov & Petrova (2006), with some minor modifications.


Results and discussion

Morphology and taxonomy


The most important diagnostic characters of the plants collected in Northeast Bulgaria and identified as Stipa ucrainica are as follows (based on our own observations and literature cited below):

Plants cespitose, forming dense tussocks with numerous leaves; basal sheaths yellow-brown, glabrous

or less frequently puberulent. Leaves almost flat to conduplicate in the field and convolute or conduplicate when dry, 0.3–0.5 mm in cross section (20 measurements); on the abaxial surface densely aculeolate and with sparse to



and Central Europe, this species group includes S. dasyphylla (Lindem.) Trautv., S. smirnovii Martinovský, S. glabrata P.A. Smirn., S. zalesskii Wilensky s.str. (syn. S. rubentiformis P.A. Smirn.), S. pontica P.A. Smirn., and S. ucrainica (Smirnov



moderately dense, up to 0.5 mm long stiff hairs, subappressed when dry (Fig. 1A); on the adaxial surface shortly hairy (with no hairs protruding between the margins of the leaf), with acuminate (not setaceous) apex. Ligules of basal leaves in vegetative tillers 1-2 mm long (16 measurements), acute or tridentate. Sheaths of stem leaves glabrous, usually not purplish when live. Lemma 17.0-18.5 mm long (six measurements), with the ventral lines of hairs ending 2.5-5.5(-6.5) mm below the base of the awn (nine measurements).

The leaves of S. ucrainica may resemble those of S. lessingiana Trin. & Rupr. and S. tirsa Steven in the field, but both species differ by the very short, only 0.1-0.3 mm long ligules of the leaves of vegetative tillers, developed as a fimbriate collar, and in abaxial leaf surface covered by very short, up to 0.2 mm long, stiff, subappressed hairs (but not aculeolate! Fig. 1 B, C). Stipa tirsa differs also by conspicuously long leaves with a setaceous apex.

According to the description given above, the

plants considered here clearly belong to the S. dasy-

phylla group, whose taxonomy is based mainly on the studies by Smirnov (Smirnow 1926, 1929; Smirnov 1928) and Martinovský (e.g., Martinovský 1975), both applying a rather splitting attitude. In Eastern

Fig. 1. Leaves of vegetative tillers (photo P. Pařil).

A - S. ucrainica: Bulgaria, Vidno village (BRNU 590 906); B - S. lesingiana: Kirgystan, Talas Valey (BRNU 590 911); C - S. tirsa: Czech Republic, southern Moravia, White Carpathians, Radějov village (BRNU 189 184).

1928; Martinovský 1975, 1980). Apart from *S. ucrainica*, they all have lemmas with ventral (or marginal) lines of hairs usually reaching the base of the awn, or ending 1(-2) mm below the base, and most of them also have thicker leaves and puberulent sheaths of the stem leaves. Thus the plants collected in Northeast Bulgaria are clearly referable to *S. ucrainica*.

Despite the conflicting opinions about the taxonomy of the *S. dasyphylla* group (see also Cvelev 1976; Freitag 1985), *S. ucrainica* is easily recognisable and therefore generally accepted on species level in all recent floras covering parts of its distribution range (Morariu 1972; Cvelev 1974; Prokudin & al. 1977), while only Cvelev (1976) preferred treating it as one of the five subspecies of *S. zalesskii*. However, a taxonomic revision of the *S. dasyphylla* group in its entire distribution range, including also molecular methods, seems to be necessary.

Stipa ucrainica is not the first species of the *S. dasyphylla* group reported to grow in Bulgaria. Recognizing six species of *Stipa*, Vulev (1963) includes *S. pontica* as native to Bulgaria. As far as we know, it has not been well recognized and identified by Bulgarian botanists, and the specimens in Bulgarian herbaria (SO, SOM, SOA) need a critical reassessment. Field observations would also be helpful, as Smirnow (1929) emphasises also the ecological differences between *S. ucrainica* and *S. pontica* as important.

Distribution, habitats, and phytosociology

Stipa ucrainica is endemic to the Pontic floristic region (Meusel & al. 1965; Moiseenko & al. 2002). It takes part in the recent steppe vegetation in East Romania, Moldova, South Ukraine (including Crimea), the southern part of European Russia (including the foothills of North Caucasus) (Dihoru & Doniță 1970; Tomescu 2000; Moiseenko & al. 2002; Shabanova 2006).

So far three localities of *S. ucrainica* have been discovered in Bulgaria (Fig. 2) and documented by herbarium specimens:

Black Sea Coast (*Northern*): between the villages of Tyulenovo and Goroun, 50 m, 43°17'40" N, 27°18'31" E (described in detail below), coll. *I. Apostolova, A. Petrova & T. Meshinev*, 11.05.2007 (SOM 164 023); the northern coastal area of the Black Sea, 10 km NW of Shabla, 5 km NE of Vidno village, Gioren place, 75 m., 43°34'38" N, 28°24'29" E, coll. *Th. Raus & F. Pina Gata* 44-1-1 (OPTIMA Iter Mediterraneum IX to Bulgaria), 06.06.1999 (BRNU 590 906).

Black Sea Coast (*Southern*): Bourgas district, in declivi stepposo-nemoroso infra viam Varna versus supra Slunchev Bryag, ca 150 m, coll. *A. Hrabětová*, 04.06.1960 (BRNU 434 864).

The Bulgarian sites are situated along the southwestern edge of the species range and represent its remarkable extension along the Western Black Sea Coast to the southwest.

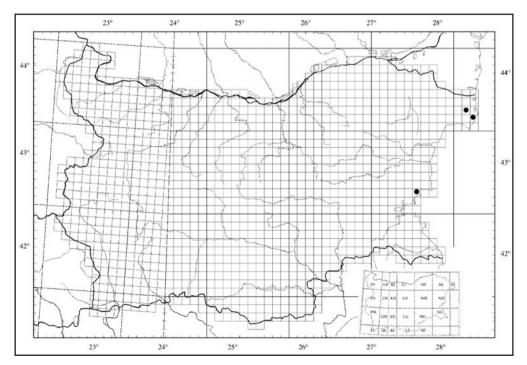


Fig. 2. UTM-based map with records of *S. ucrainica* in Bulgaria.

The Tyulenovo site is situated close to the road between Tyulenovo and Goroun villages. On May 11, 2007, the plants were in full blossom (Fig. 3). The flowering and fruiting period lasted until mid-June. The site represents an extensive pasture, with about remaining 3 ha of natural vegetation surrounded by vast arable land. It is situated in a slight depression with relatively shallow soils, and this may be the reason for not being ploughed up yet. The locality is found on a narrow strip of Neogen carbonate deposits surrounded by **Ouaternary eolian formations (Cheshitev & Kanchev** 1989). Presumably, geological peculiarities support the existence of the feather-grass community in this site. The position in a shallow depression enhances the soil moisture: S. ucrainica is considered less xerophilous (together with S. tirsa) and at the same time more tolerant of soil salinity than the other Ukrainian feathergrasses (Prokudin & al. 1977; Romashchenko 2006). The proximity of the sea coast also corresponds to the ecological requirements of S. ucrainica.

The vegetation was documented from two sample plots (Table 1). Both relevés were made on level terrain, at 50 m altitude. The total projection cover of the vegetation was 90%. The cover of stones and pebbles on the soil surface was under 5%. With more than 50 species (70 species were identified altogether) found per relevé, the community had remarkable floristic diversity. All species found were herbs, with strong prevalence of perennials (66%).

The floristic composition of the steppe community corresponds well to the association Stipo ucrainicae-Festucetum valesiacae Dihoru 1970, described from the Babadag Plateau in the Romanian Dobroudzha, about 100 km northwards (Dihoru & Doniță 1970). However, some of the species listed as diagnostic for the association in Romania, namely Amygdalus nana L., Centaurea orientalis L., C. rutifolia subsp. jurineifolia (Boiss.) Nyman, Dianthus pallens Sm., Stipa pulcherrima Koch and Veronica austriaca subsp. jaquinii (Baumg.) Malý, were not present in our sample plots, but all have been found in similar habitats in the neighbouring territories. The site in the Babadag Plateau was surrounded mostly by oak forests of the Quercetea pubescenti-petraeae class, while in Bulgaria, to the contrary, the surrounding landscape has been intensively used for centuries, mainly as arable land. This might have caused local extinction of some species and thus the species diversity has been somewhat lower than in similar stands in the Romanian locality.

With regard to floristic elements, the relation of the Tyulenovo steppe stands to the Pontic floristic province was manifested by the large share (35.2%) of species with Pontic distribution (Pontic, Ponto-Pannonic, Ponto-Siberian, Ponto-E-Mediterranean, etc.). Another 29.5% of the plants represent some widely distributed species (Euro-Asiatic, Circumboreal, Subcosmopolitan, etc.). The Mediterranean influence was also strong, as 27.2% of the species present



in the relevés have been related to this floristic region, including the East Mediterranean. Mediterranean-Oriental Mediterranean-Turanian species. With regard to floristic elements, the Bulgarian stands were very similar to the Stipo ucrainicae-Festucetum valesiacae in the Romanian Dobroudzha. A higher proportion of Mediterranean elements in the Bulgarian site may be explained by its position farther to the south and lower altitude.

Fig. 3. *S. ucrainica* dominated the vegetation in May 2007 (photo I. Apostolova).

The Romanian and the Bulgarian sites have also similar abiotic conditions: they are both situated close to the Black Sea, on cretaceous deposits and have similar climate characterized by a pronounced summer drought period (cf. Dihoru & Doniță 1970).

For these reasons, we consider the Tyulenovo steppe community as a fragment of a large true lowland and colline West Pontic grass steppes, with *Stipa lessingiana* and *S. ucrainica* as dominant species (Jordanoff 1936; Bohn & al. 2003), reaching also Northeast Bulgaria, i.e. South Dobroudzha.

Floristic element	Species	rel. 1	rel. 2	Constancy in Dihoru & Doniță (1970)	
1	2	3	4	5	
Diagnostic for the association					
Pont	Stipa ucrainica	3	3	II	
Pont-Med	Convolvulus cantabrica	+	+	III	
Euro-Sib	Salvia nutans	+	+	II	
Pont-Pan-Bal	Iris pumila	+	+	Ι	
Med-subMed	Teucrium polium	+	+	III	
Euro-Orient	Vinca herbacea		+	III	
Bal	Achillea clypeolata		+	II	
E. Med	Scorzonera mollis		+	Ι	
Festucion val	esiacae, Festuco-Brometea				
Euro-Sib	Festuca valesiaca	+	+	V	
Pont-Med	Eryngium campestre	+	+	IV	
Euro-As	Stipa capillata	+	1	II	
Euro-As	Falcaria vulgaris	+	+	II	
Euro-As	Medicago minima	+	+	Ι	
Med-subMed	Teucrium chamaedrys	+		IV	
Euro-As	Phleum phleoides	+		III	
Euro-As	Thlaspi perfoliatum	+		Ι	
Euro-As	Bromus squarrosus		+	Ι	
Other species	3				
Med-Orient	Adonis flammea	+	+	Ι	
Euro-Pont	<i>Agropyron cristatum</i> subsp. <i>pectinatum</i>	+	+	Ι	
Euro-Orient	Alyssum hirsutum	+	+		
Euro-As	Arenaria leptoclados	+	+		
Pont-Bal	Carduus thoermeri	+	+	Ι	
Kos	Cerastium glomeratum	1	+		
subMed	Euphorbia agraria	+	+	Ι	
Euro-As	Euphorbia helioscopia	+	+		
Pont-CAs	Galium octonarium	1	+		
Euro-As	Geranium rotundifolium	+	+		
Med-subMed	Legousia speculum-veneris	1	+		
Pont-Pan-Bal	Marrubium peregrinum	+	+	II	
subMed	Ornithogalum kochii	+	+		
Med	Scandix australis	+	+		
Euro-As	Senecio vernalis	+	+		

 Table 1. Stipo ucrainicae-Festucetum valesiacae Dihoru 1970.

Conclusions

The presence of *Stipa ucrainica* in Northeast Bulgaria in the remains of a remarkable steppe community confirms that true steppes have extended to Northeast Bulgaria (Jordanoff 1936; Bohn & al. 2003). The small remaining patches of this vegetation deserve strict conservation. The studied locality and the site close to the Vidno village are situated within a proposed Natura 2000 pSCI zone (BG0000130 Kraimorska Dobroudzha).

1	2	3	4	5
subCosmop	Erodium cicutarium	+	+	
Euro-As	Sherardia arvensis	+	1	
Pont	Tanacetum millefolium	+	+	
Med-subMed	Trifolium scabrum	+	+	
Med	Trigonella gladiata	+	+	
Pont-CAs	Elymus hispidus		+	
Pont-Med	Ajuga chamaepytis	+		
Euro-OT	Allium rotundum	r		Ι
E. Med	Alyssum strigosum	+		
Euro-As	Arabis auriculata		+	
Pont-Sib	Aster oleifolius		+	
Euro-As	Bromus arvensis	+		
Med-OT	Calepina irregularis	+		
Euro-Med	Centaurea solstitialis	+		
Med	Coronilla scorpioides		+	
Med-subMed	Crepis sancta	+	+	
Pont-Sib	Dianthus roseoluteus		+	
Circumbor.	Erophila verna	+		
Pont	Erysimum bulgaricum		+	
Pont-CAs	Galium tenuissimum		+	
Med-As	Galium verticillatum		+	
subMed	Helianthemum salicifolium	1	+	
Euro-Med	Inula oculus-christi	+		
Euro-As	Lamium ampexicaule		+	
Pont-Med	Lathyrus setifolius	+		
Pont-Sib	Linaria genistifolia		+	Ι
Med-subMed	Linum austriacum	+		
Pont-E. Med	Potentilla mollicrinis		+	
Pont-Pan	Salvia austriaca	+		Ι
Pont-Med	Seseli tortuosum		r	
Euro-As	Silene conica		+	
SE-Europ.– Southsiber	Thymus glabrescens		+	
Med-subMed	Trigonella monspeliaca		+	
Med-Orient	Valerianella costata	1		
Med-CAs	Valerianella muricata		+	
Pont-Med	Valerianella pumila	+	+	
Med-subMed	Verbascum sinuatum	+		
Med-OT	Vicia peregrina	+	+	

Due to its assumed rarity and confinement to endangered habitats in Bulgaria, *S. ucrainica* should also be included in the National Red List of Vascular Plants and Fungi and in the new edition of the *Bulgarian Red Data Book*. The national status evaluation based on *IUCN Red List Criteria* (IUCN 2001) resulted in **CR [B1ab(iii)+2ab(iii)].**

Stipa ucrainica is included in the *Ukrainian Red Data Book* (Tkachenko 1996) and the *Romanian Red List* (Dihoru & Dihoru 1994) as Vulnerable, because its populations have strongly decreased outside the nature reserves. In Moldova, the feather-grass steppes and *S. ucrainica* in particular are considered rare, threatened and are also subject to conservation measures (Shabanova 2006).

Acknowledgements. The financial support of Plantlife International and the Dutch Ministry of Agriculture, Nature and Food Quality (Project Important Plant Areas) is gratefully acknowledged. The work done by J. Danihelka was supported by the research grants MSM0021622416 and LC06073, and by the long-term research plan AV0Z60050516 of the Institute of Botany of the Czech Academy of Sciences. Petr Pařil (Brno) kindly prepared the microphotographs. We are grateful to the anonymous reviewer for the valuable comments on the original version of the manuscript.

References

- Apostolova, I. & Meshinev, T. 2006. Classification of semi-natural grasslands in Northeast Bulgaria Ann. Bot. (Rome), nuova serie, 6: 29-52.
- **Assyov, B. & Petrova, A.** (eds) 2006. Conspectus of the Bulgarian Vascular Flora. Distribution Maps and Floristic Elements. Ed. 3. BBF, Sofia.
- Bohn, U., Gollub, G., Hettwer, Ch., Neuhäuslová, Z., Schlüter, H. & Weber, H. 2003. Karte der natürlichen Vegetation Europas. Maßstab 1 : 2 500 000. Erläuterungstext. Bundesamt für Naturschutz, Bonn.
- **Cvelev, N.N.** 1974. *Stipa* L. In: **Fedorov, A.A.** (ed.), Flora of the European Part of the USSR. Vol. 1, pp. 323-332. Nauka, Leningrad (in Russian).
- Cvelev, N.N. 1976. Grasses of the USSR. Nauka, Leningrad (in Russian).
- Cheshitev, G. & Kanchev, I. (eds). 1989. Geological Map of Bulgaria, scale 1: 500 000. Geol. Committee, Sofia (in Bulgarian).
- Dihoru, G. & Dihoru, A. 1994. Rare, threatened and endemic plant species of Romania. A Red List. Lucr. Gråd. Bot., **1993-1994**: 173-199 (in Romanian).
- Dihoru, G. & Doniță, N. 1970. Flora and Vegetation of Babadag Plateau. Edit. Acad. Rep. Soc. România, Bucharest (in Romanian).
- Freitag, H. 1985. The genus Stipa (Graminae) in Western Asia. Notes Roy. Bot. Gard. Edinburgh, 42(3): 355-489.

- **IUCN.** 2001. IUCN Red List Categories and Criteria. Version 3.1. IUCN Species Survival Commission. IUCN, Gland & Cambridge.
- Jordanoff, D. 1936. Über die Verbreitung der Steppenvegetation in Bulgarien. – Sborn. Bälg. Akad. Nauk., Klon Prir.-Mat., **32**: 1-105 (in Bulgarian).
- Kozhuharov, S. (ed.). 1992. Field Guide to the Vascular Plants in Bulgaria. Naouka & Izkoustvo, Sofia (in Bulgarian).
- Martinovský, J.O. 1975. Taxonomische Studie über die *Stipa*-Serie *Dasyphyllae*. XXV. Beitrag zur Kenntnis der Gattung *Stipa*. – Preslia, 47(3): 249-261.
- Martinovský, J.O. 1977. Clavis analytica nec non descriptiones breves taxorum generis *Stipa* in Europa centrali provenientium. – Preslia, **49**(2): 97-113.
- Martinovský, J.O. 1980. *Stipa* L. In: Tutin, T.G. & al. (eds), Flora Europaea. Vol. 5, pp. 247-252. Cambridge Univ. Press, Cambridge.
- Meusel, H., Jäger, E. & Weinert, E. (eds). 1965. Vergleichende Chorologie der zentraleuropäischen Flora. Vol. 1. Text. Gustav Fischer, Jena.
- Moiseenko, I., Górski, P. & Boiko, P. 2002. Contributions to the flora of steppes of the Black Sea region (Ukraine). Roczn. Akad. Roln. Poznaniu, 347, Bot. 5: 123-134.
- **Morariu, I.** 1972. *Stipa* L. In: **Săvulescu, T.** (ed.), Fl. Reipubl. Popularis Romanicae. Vol. **12**, pp. 190-207. Editio Acad. Reipubl. Popularis Romanicae, Bucharest (in Romanian).
- Prokudin, Yu.N., Vovk, A.G., Petrova, O.A., Ermolenko, E.D. & Vernichenko, Ju.V. 1977. Grasses of Ukraine. Naukova Dumka, Kiev (in Russian).
- Romashchenko, K. 2006. Ecological niches of Ukrainian feathergrasses: differentiation, structure, limiting factors. – Ukrayins'k. Bot. Zhurn., **63**(4): 480-494 (in Ukrainian).
- Shabanova, G. 2006. Steppic communities of forest-steppe teritorries in Moldova, their state and protection. – In: Academician Leo Berg-130: collection of scientific articles. Pp. 28-37. Bendery, Eco-TIRAS (in Russian).
- Smirnov, P.A. 1928. *Stipa* L.. In: Fedchenko B.A. (ed.), Flora of the Southeast of the European part of the USSR. Vol. 2, pp. 1-20 (ed. separate). Leningrad (in Russian).
- Smirnow, P. 1926. Zwei neue russische Stipen. Feddes Repert., 22: 374-375.
- Smirnow, P. 1929. Neue Stipen. Feddes Repert., 26: 264-271.
- Tkachenko, V. 1996. The Ukrainian feathergrass *Stipa ucrainica* P. Smirn. – In: Shelyag-Sosonko, Y. (ed.), Red Data Book of Ukraine. Vol. 2. Flora, Kiiv (in Ukrainian).
- Tomescu, A. 2000. Evaluation of Holocene pollen records from the Romanian Plain. – Rev. Paleobot. & Palynol., **109**: 219-233.
- **Tzonev, R., Roussakova, V. & Dimitrov, M.** 2005. The Western-Pontic steppe vegetation in Bulgaria. – Hacquetia, 5(1): 5-23.
- Vulev, S. 1963. *Stipa* L. In: Jordanov, D. (ed.), Fl. Reipubl. Popularis Bulgaricae. Vol. 1, pp. 265-272. In Aedibus Acad. Sci. Bulgaricae, Serdicae (in Bulgarian).
- Westhoff, V. & van der Maarel, E. 1980. The Braun-Blanquet approach. – In: Whittaker, R.H. (ed.), Classification of Plant Communities. Ed. 2, pp. 289-399. Dr. W. Junk Publishers, The Hague, Boston & London.